

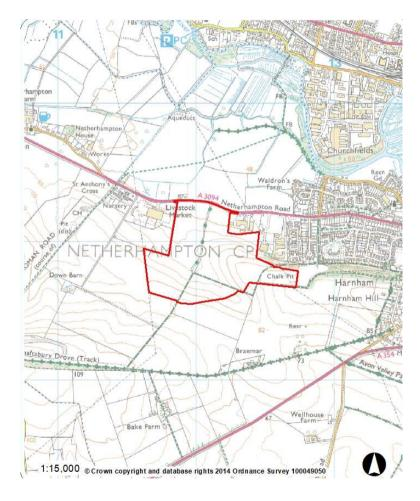
Strategic Planning Committee

11th December 2019

6) 19/05824/OUT Land South of Netherhampton Road, Salisbury

Mixed use development comprising of residential (Class C3) up to 640 dwellings, local centre (Class A1), primary school (1.8 ha), employment (2 ha) public open space including country park (10 ha), landscaping, 2 vehicular accesses, estate roads including loop road in detail and associated infrastructure and landscaping.

Recommendation: Approve with Conditions

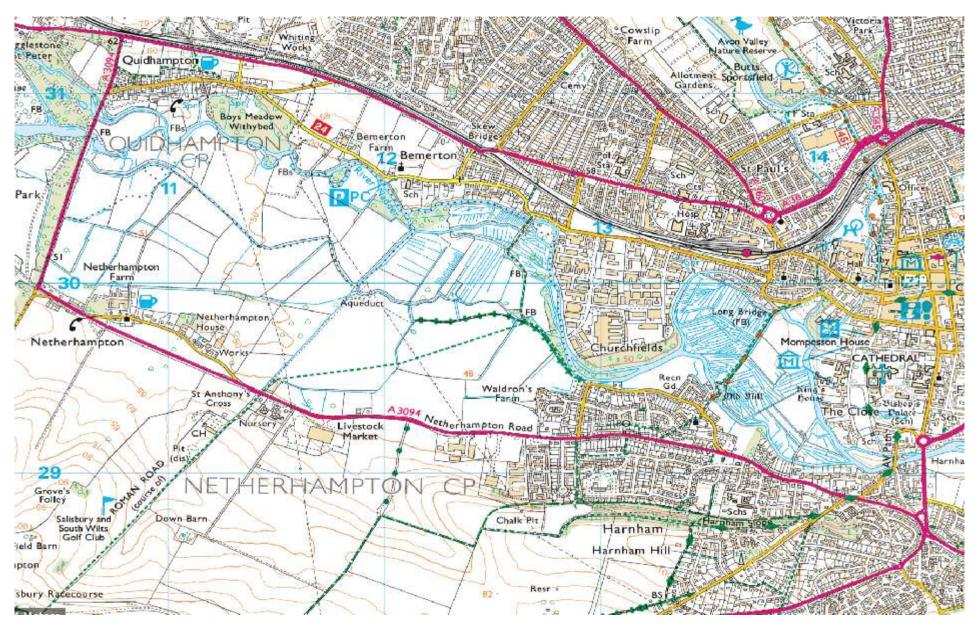




Site Location Plan

Aerial Photography

Site context



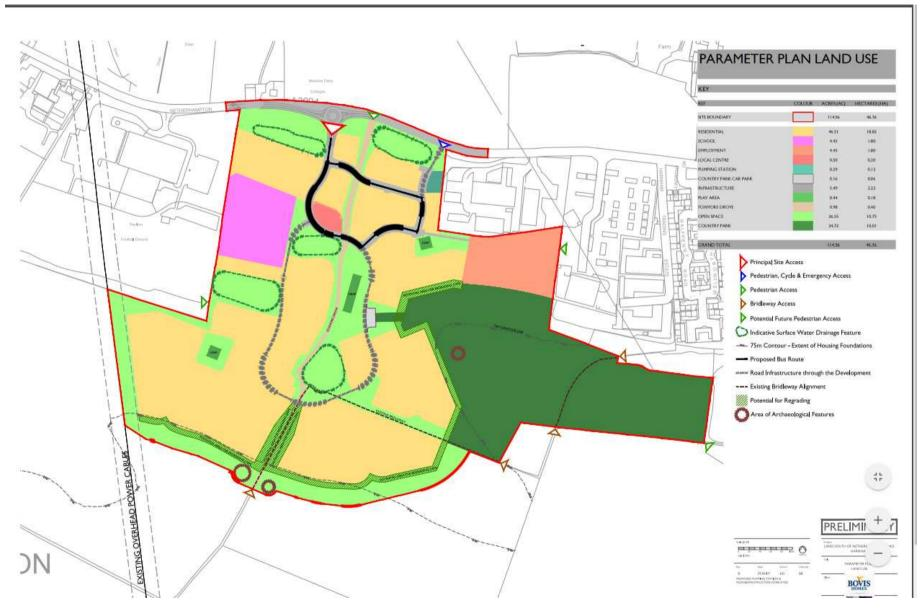
Site layout plan



Site constraints Plan



Land use Plan



General road arangement



New roundabout



View from Netherhampton road





View from the North opposite the site



For 70° view, refer to image below







Park Wall junction



The Harnham Gyratory





Strategic Planning Committee

11th December 2019